

Bureau of Land Management

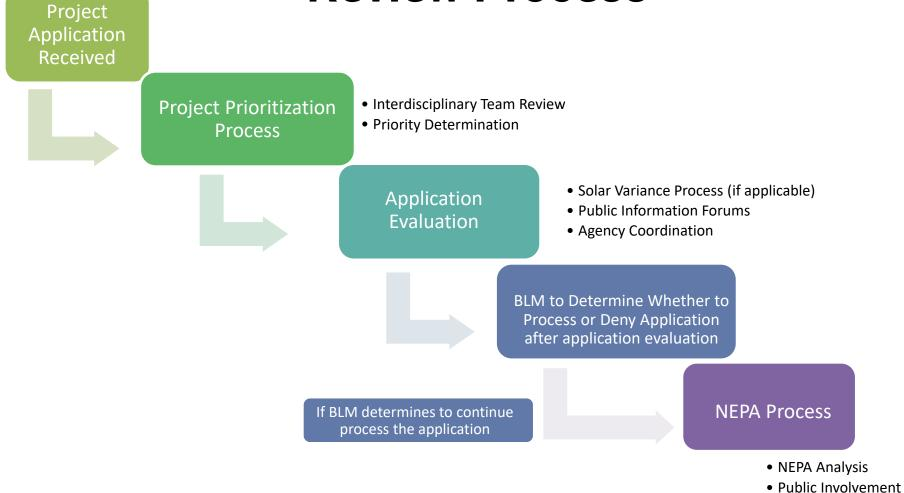
Southern Nevada District – Renewable Energy Program Update

June 7, 2022

Agenda

- Introductions
- Renewable Energy Application Review
- SNDO Workload Summary
- Project Overview By Area
- Contact Information

Review Project Application Review Process



3



Renewable Energy Application Evaluation Process

- The right-of-way regulations provide direction on solar and wind energy development applications located on BLM managed public lands.
- The BLM evaluates the appropriateness of right-of-way applications for utility-scale solar energy development on a case-by-case basis, based on:
 - Environmental considerations
 - Coordination with appropriate federal, state, and local agencies and Tribes
 - Public outreach
- The regulations state information provided by the applicant and other parties can be utilized when evaluating the appropriateness of an application.
- As part of the evaluation, the BLM schedules a public information forum and an agency meeting to gather input.



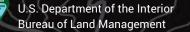
Renewable Energy Application Evaluation Process

- Information gathered during the input period will inform the application evaluation process including the BLM determination on whether to continue to process or to deny the right-of-way application.
- The application evaluation determination is separate and comes before the National Environmental Policy Act process.

E&I Team Workload Summary

Construction: Active

- Yellow Pine Solar & Trout Canyon Substation (250MW of 500MW) (Pahrump Valley)
- Gemini Solar (690MW)
- Construction: Pending
 - Dry Lake Solar (NV Energy) (150MW) (Dry Lake SEZ)
- Support for Solar Development on Moapa Reservation (Gen-tie lines and other supporting infrastructure)
 - Arrow Canyon Solar Construction Active
 - Southern Bighorn Solar I & II (ROW pending)
 - Chuckwalla Solar DEIS under development
 - Yah-Thumb Solar DEIS under development

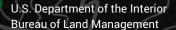


E&I Team Workload Summary Cont'd

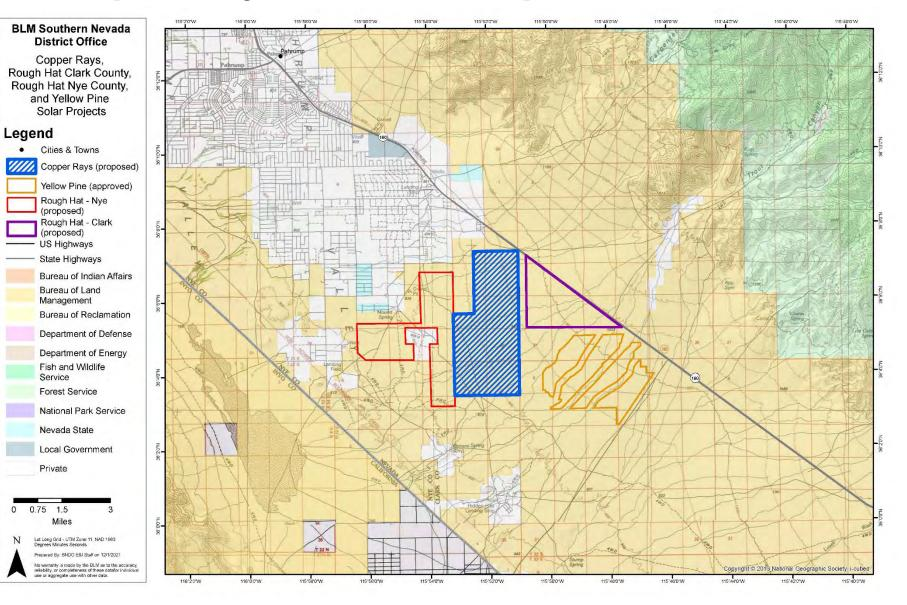
30 Pending Applications for Utility-Scale Renewable Energy Development Projects (As of June 7, 2022)

- Pahrump Valley
- Amargosa (15 applications)
- Indian Springs
- Jean
- Laughlin
- APEX area
- Vicinity of Moapa Reservation

<u>3 Pending Applications</u> for Wind Energy Site Testing and Monitoring (Type II applications) (Not in FY2022-2025 Plan of Work)



Pahrump Valley Overview Map





Pahrump Valley: Copper Rays Solar

Next Step: Notice of Intent to Prepare an EIS & RMPA Status: Application Evaluation Approved; proposed project lands segregated from mineral entry

Project Stats -

- Applicant: Copper Rays Solar, LLC (Leeward)
- 5,127 acres
- 700 MW
- Nye County
- Interconnection at VEA Gamebird Substation

Project Website: https://eplanning.blm.gov/eplanning-ui/project/2019523/510



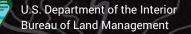
Pahrump Valley: Rough Hat Clark County Solar

Next Step: Notice of Intent to Prepare an EIS & RMPA Status: Application Evaluation (Variance) Approved; proposed project lands segregated from mineral entry

Project Stats -

- Applicant: Candela Renewables
- 2,400 acres
- 400 MW
- Clark County
- Interconnection at Trout Canyon Substation (Gridliance)

Project Website: https://eplanning.blm.gov/eplanning-ui/project/2019992/510



Pahrump Valley: Other Applications

Rough Hat Nye County Solar

- Status <u>Paused</u>
- Stats: Candela Renewables / 2,400 acres / 500MW / Nye County / proposed project lands segregated from mineral entry

Golden Currant Solar

- Status Medium Priority, Pre-Application Evaluation
- Stats: Noble Solar, LLC (Primergy) / 4,364 acres / 400 MW / Clark County

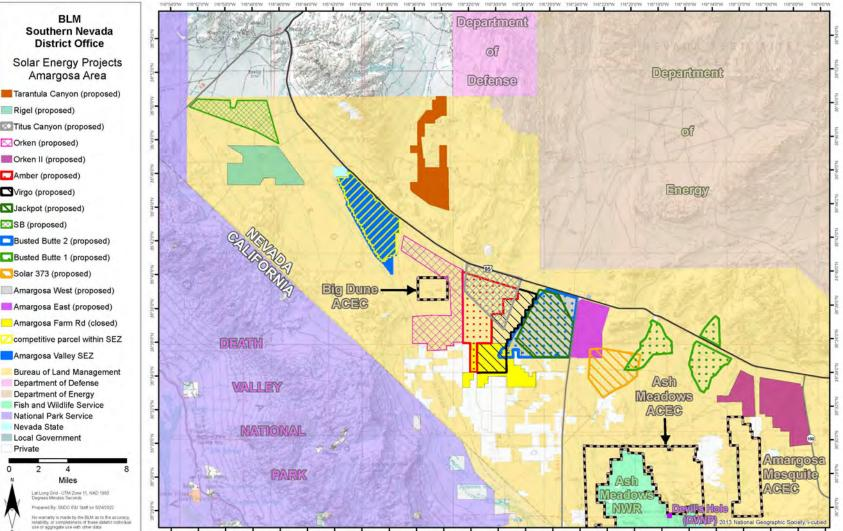
Mosey Solar

- Status Pending Prioritization
- Stats: Renew Development HoldCo LLC (Clearway) / 3,472 acres / 500 MW / Clark & Nye Counties

U.S. Department of the Interior Bureau of Land Management

Amargosa Valley – 15 pending applications

* Application received 6/2/2022 not depicted on this map (Ponderosa Solar)



nogen wogen wo



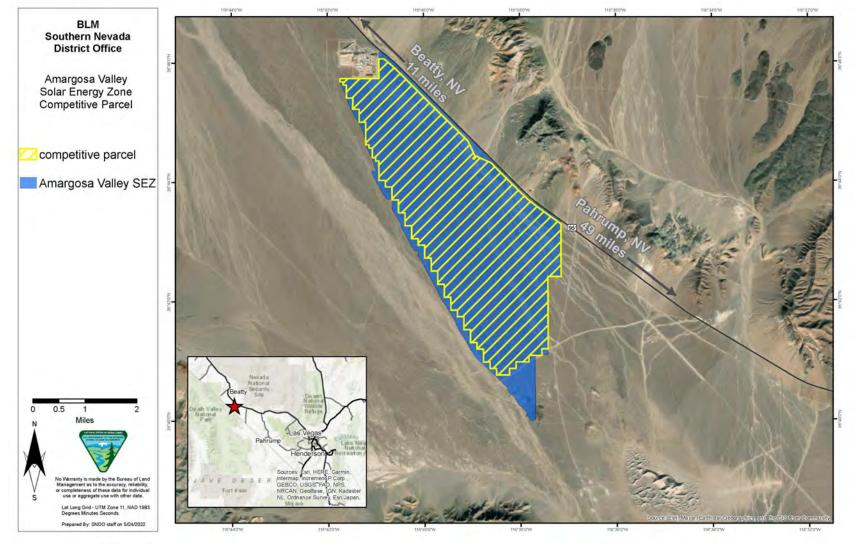
Amargosa Valley Overview

Status: BLM is coordinating with NPS/FWS on next steps for considering Solar Energy Development outside the Solar Energy Zone in the Amargosa area.

Information -

- Amargosa Valley is in Nye County
- Most of Amargosa Valley is identified as NPS Area of High Potential Resource Conflict (Solar PEIS).
- Most of the Amargosa Valley is identified as Priority 2 Desert Tortoise Connectivity Habitat (Solar PEIS).
- Sensitive beetle species endemic to Big Dune and Lava Dune.
- Concerns relating to groundwater use.
- Solar Exclusion (Solar PEIS) area Orken II application wholly within Solar Exclusion.

Amargosa Valley: Amargosa Valley Solar Energy Zone Map



Amargosa Valley: Amargosa Valley Solar Energy Zone

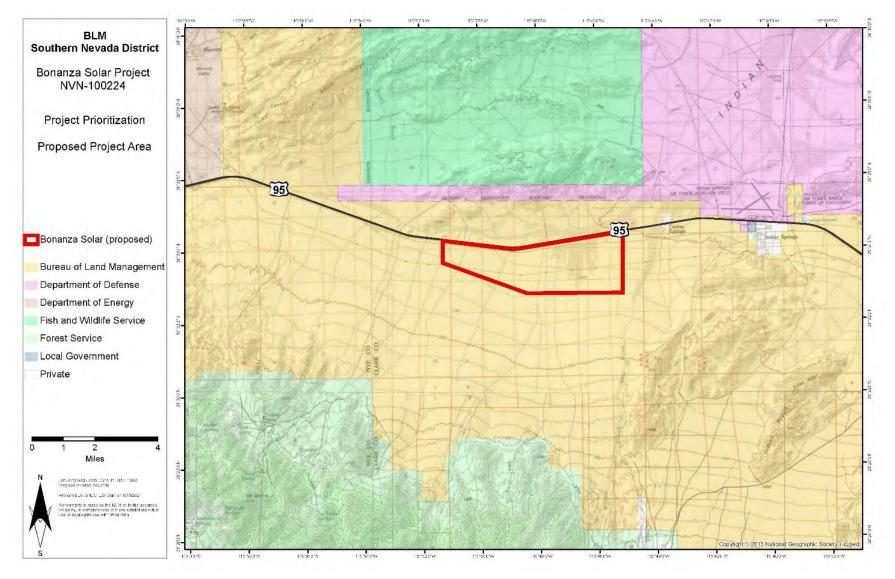
- Status: Open public comment period Determination of NEPA Adequacy (DNA) for leasing action
- DNA relies on analysis in Solar PEIS Record of Decision -<u>https://solareis.anl.gov/documents/index.cfm</u>
- Comments that would be the most helpful during the review period are those that identify any new or changed circumstances that may affect the development of the Solar Energy Zone.
- Written comments can be submitted by 4:30pm on June 17, 2022
 - email: BLM_NV_SND_EnergyProjects@blm.gov
 - mail: Bureau of Land Management, Pahrump Field Office, Attn: Energy & Infrastructure Team, 4701 N. Torrey Pines Dr., Las Vegas, NV 89130.

Website: https://eplanning.blm.gov/eplanning-ui/project/2019939/510

Next Step: Competitive offering for issuance of solar energy development lease of parcel (7,232 acres).

U.S. Department of the Interior Bureau of Land Management

Indian Springs: Bonanza Solar Map



Indian Springs: Bonanza Solar

Next Step: Application Evaluation (Variance Process) – Target Fall of 2022

Status: Working on Variance Factor - Priority 1 Desert Tortoise Connectivity

Project Stats -

- Applicant: Bonanza Solar, LLC (EDF Renewables)
- 5,133 acres
- 300-600 MW
- Nye and Clark Counties
- Desert View Substation Interconnection

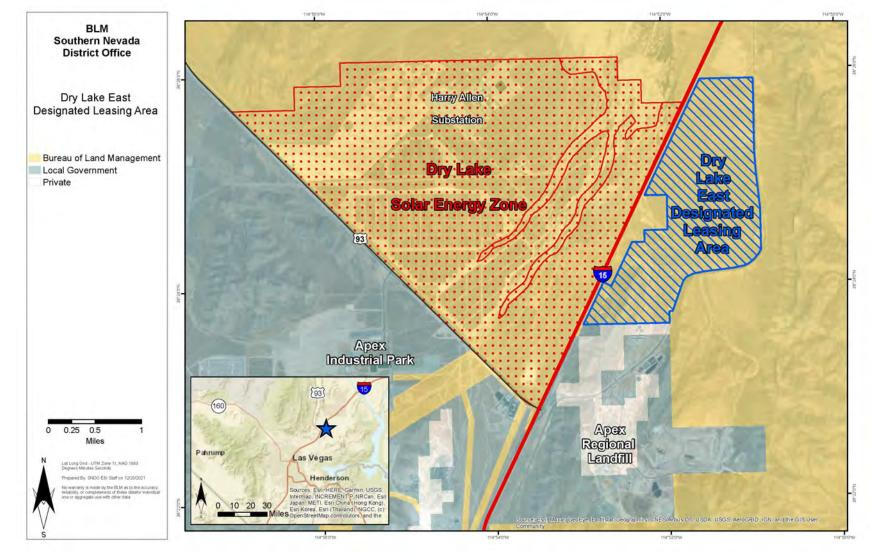
Indian Springs: Other Application

South Ridge Solar

- Status: Not in FY2022-2025 Plan of Work
- Stats: Solar PEIS "Pending Application" / 2,250 acres / 50 MW / Medium Priority / (Leeward)

U.S. Department of the Interior Bureau of Land Management

Dry Lake East Designated Leasing Area





Dry Lake East Designated Leasing Area

- Next Step: Environmental Analysis / Development of Regional Mitigation Strategy
- Status: Preferred Applicant Determined (13 bids received, winning bid \$10,288,780); Application Filing Due June 20th; Plan of Development Filing Due July 18th.

Project Stats -

- Applicant: Boulevard Associates, LLC (NextEra)
- 1,635 acres
- TBD MW
- TBD Interconnection

U.S. Department of the Interior Bureau of Land Management

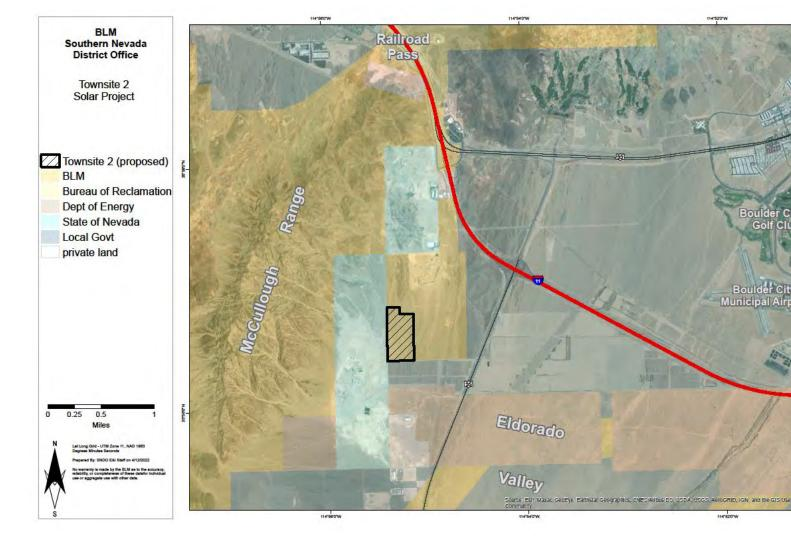
Eldorado Valley: Townsite Solar 2

Boulder Creek

Golf Club

Boulder City Municipal Airport

114"520"W



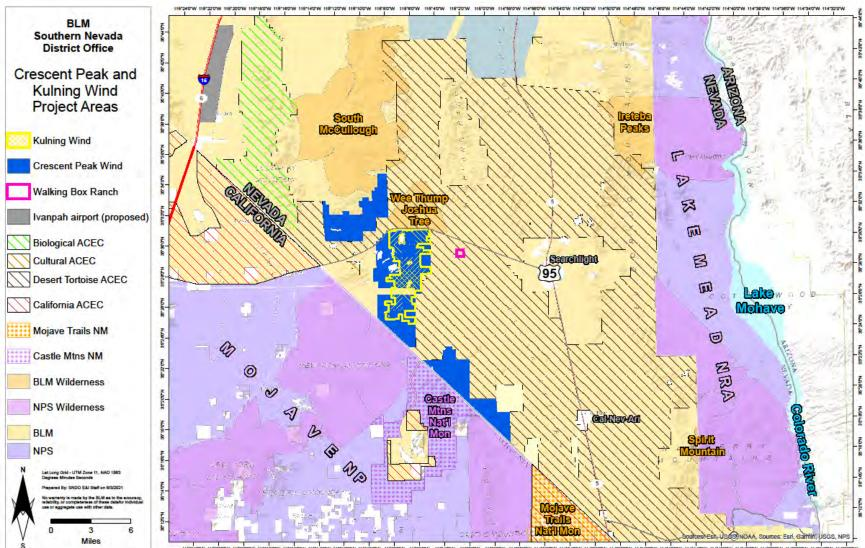
Eldorado Valley: Townsite Solar 2

Next Step: Application Evaluation Input Meetings (Agencies / Public) Status: Prioritization Completed – High Priority

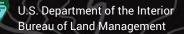
Project Stats -

- 80 acres
- 19 MW
- Clark County
- Interconnection at WAPA Substation

Searchlight: Kulning Wind Energy Project



115'24'0'W 115'220'W 115'200'W 115'18'0'W 115'180'W 115 OW 1147480W 1147460W 1147440W 1147420W 1147400W 1147380W 1147360W 1147340W 1147320W

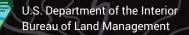


Searchlight: Kulning Wind Energy Project (Not in FY2022-2025 Plan of Work)

Next Step: Application Evaluation (CPP - Initiate work 2026) Status: Low Priority Project, may not be feasible to authorize Project Stats –

- Applicant: Crescent Peak Renewables (Eolus)
- 9,264 acres
- 308 MW
- Clark County
- Sloan Canyon Switching Station Interconnection

FAST-41 Dashboard: https://www.permits.performance.gov/permitting-project/kulning-wind-energy-project



Contact Information

EMAIL: BLM_NV_SND_EnergyProjects@blm.gov

MAIL: BLM Southern Nevada District Office Attn: Energy & Infrastructure Team 4701 N. Torrey Pines Drive Las Vegas, NV 89130